

Subdivision & Land Development January 24, 2020 – February 20, 2020 Berks County Planning Commission



Types of New Development

Housing: 1 Total Units

Single Family Detached 1



Apartments 0



Townhouse 0



Mobile Homes 0

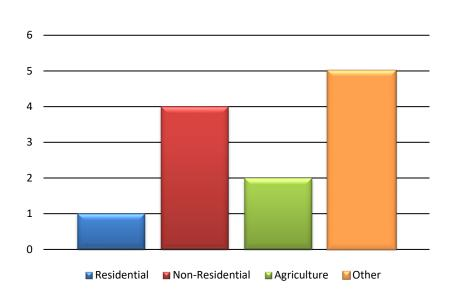


Semi Detached 0



Plan Activity

Total
12
Subdivision/Lot Line
Adjustment
6
Land Development
6
Acres
89.11



^{*}Annexations, Municipal, Recreation, etc.

Non-Residential: 469,162 Total Square Feet

Agriculture 45,120



Industrial/ Warehouse 420,000



Commercial 4,042



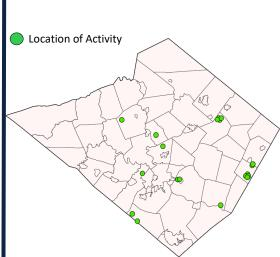
Public Quasi 0

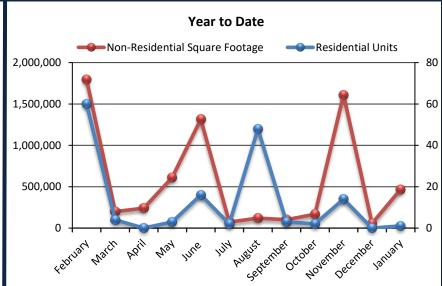


Commercial Recreational



Location of Activity





^{*}Please refer to Monthly Subdivision Review Activity Report for details.

BERKS COUNTY PLANNING COMMISSION

LAND DEVELOPMENT AND SUBDIVISION

ACTIVITY

MONTHLY REPORT

January 24, 2020 to February 20, 2020

LAND DEVELOPMENTS AND SUBDIVISIONS

ACTIVITY

January 24, 2020 to February 20, 2020

SKETCH PLANS – REVIEW

1.<u>Borough of Boyertown (S. Reading Avenue & W. Phila. Avenue), Boyertown</u> Borough – File #11-13407

Location: Approximately 190-feet southwest of the intersection of W.

Philadelphia Avenue (S.R. 0073) and South Reading Avenue

(S.R. 0562).

Applicant: Borough of Boyertown
Owner: Borough of Boyertown
Surveyor: John T. Aston, III, PE, PLS
of Lots or Units: 5 Annexations, 3 EX Public

Area to be Developed: 1.11
Total Acreage: 1.11
Linear Feet (street): N/A
Density: N/A
Sewer: N/A
Water: N/A

2. Herceg Annexation, Brecknock Township - File #12-12676

Location: East side of New Holland Road (S.R. 0625) at the Berks and

Lancaster County Line.

Applicant: Frank B. and Karen L. Herceg
Owner: Frank B. and Karen L. Herceg

Surveyor: John W. Hoffert, PLS # of Lots or Units: 1 Annexation, 1 Residue

Area to be Developed: 0.413
Total Acreage: 87.94
Linear Feet (street): N/A
Density: N/A
Sewer: N/A
Water: N/A

SKETCH PLANS - REVIEW (CONT.D)

3. Swartz/Lewis Subdivision, Brecknock Township - File #12-13410

Location: South side of Alleghenyville Road approximately 2,400-feet east of

Pennypacker Road.

Applicant: Dennis I. Swartz
Owner: Dennis I. Swartz
Surveyor: John W. Hoffert, PLS
of Lots or Units: 1 SF, 1 Residue

Area to be Developed: 10.753
Total Acreage: 36.724
Linear Feet (street): N/A
Density: 0.054
Sewer: 1 OL
Water: 1 OL

4. Temple Fire Company Number 1, Muhlenberg Township - File # 42-10888

Location: Southwest corner of Mt. Laurel Avenue and Kutztown

Road.

Applicant: Muhlenberg Township
Owner: Temple Fire Company #1

Surveyor: Tarson, LLC # of Lots or Units: 2 EX Public

Area to be Developed: 0.499
Total Acreage: 0.499
Linear Feet (street): N/A
Density: N/A
Sewer: N/A
Water: N/A

PRELIMINARY PLANS - REVIEW

1. Church Hill Farms, LLC, Colebrookdale Township - File #16-11122

Location: North side of Township Line Road approximately 500-feet

east of Washington Road.

Applicant: William Smith

Owner: Church Hill Farms, LLC Surveyor: John W. Hoffert, PLS, LTD.

of Lots or Units: 1 Agriculture

Area to be Developed: 3.4

Total Acreage: 25.951

Linear Feet (street): N/A

Density: N/A

Sewer: 1 P

Water: 1 OL

2. Reitnouer Production Facility LDP, Ontelaunee Township - File #45-13405

Location: Northeast side of the Pottsville Pike (S.R. 0061) and Lake

Shore Drive (S.R. 0073) intersection.

Applicant: Reitnouer Real Estate LP

Owner: Greater Berks Development Fund

Surveyor: Bogia Engineering, Inc.

of Lots or Units: 1 Industrial

Area to be Developed: 50.0
Total Acreage: 66.29
Linear Feet (street): N/A
Density: N/A
Sewer: 1 P
Water: 1 P

FINAL PLANS - REVIEW

1. <u>Jiffy Lube Multi-Care Services</u>, <u>Amity Township – File #4-13096</u>

South side of West Benjamin Franklin Highway (US 422) Location:

approximately 700-feet west of the Maplewood Drive

intersection.

Applicant: Jiffy Lube International 1123 Douglassville, LLC Owner: Surveyor: Sevan Engineering, PC

of Lots or Units: 1 Commercial

Area to be Developed: 0.97 Total Acreage: 2.58 Linear Feet (street): N/A Density: N/A Sewer: 1 P 1 P Water:

2. Gerry Noecker Poultry Operation, Centre Township - File #15-13408

East side of Tilden Road north of Irish Creek Road. Location:

Applicant: Gerry Noecker Owner: Gerry Noecker

Red Barn Consulting, Inc. Surveyor:

of Lots or Units: 1 Agriculture

Area to be Developed: 7.0 Total Acreage: 58.97 Linear Feet (street): N/A Density: N/A Sewer: N/A Water: 1 OL

3. 11 Christy Court - Mackenzie/ Baker Lots Annexation, Robeson Township - File #51-13412

Location:

Southern side of Christy Road. Applicant: Scott and Lisa Mackenzie

Owner: Ericka E. Baker Surveyor: Ludgate Engineering # of Lots or Units: 1 Annexation, 1 Residue

Area to be Developed: 0.108 8.974 Total Acreage: Linear Feet (street): N/A N/A Density: Sewer: N/A Water: N/A

FINAL PLANS - REVIEW (CONT'D)

4. Smoke-Mine Annexation, Rockland Township – File #53-13409

Location: East and west sides of Smoketown Road (S.R. 1029) at the

intersection with Cider Mill Road.

Applicant: Bill Weaver Owner: Bill Weaver

Surveyor: Berks Surveying & Engineering, Inc.

of Lots or Units: 3 Annexation

Area to be Developed: 14.47
Total Acreage: 14.47
Linear Feet (street): N/A
Density: N/A
Sewer: N/A
Water: N/A

5. Riverfront FCU, Spring Township - File #59-9280

Location: Northeast side of the Broadcasting Road and Keiser Boulevard

intersection.

Applicant: Riverfront FCU

Owner: Close Keiser Associates, LP

Surveyor: Impact Engineering # of Lots or Units: 1 EX Commercial

Area to be Developed: 0.37
Total Acreage: 2.696
Linear Feet (street): N/A
Density: N/A
Sewer: N/A
Water: N/A

6. 3209/3209R Oley Turnpike Road, St. Lawrence Borough - File #60-13406

Location: Northern side of Oley Turnpike Road approximately 150-feet

east of Bingaman Street.

Applicant: Reading Real Estate, LLC Owner: Reading Real Estate, LLC

Surveyor: Berks Surveying & Engineering, Inc.

of Lots or Units: 1 EX Commercial, 1 Other

Area to be Developed: 0.02
Total Acreage: 1.3
Linear Feet (street): N/A
Density: N/A
Sewer: N/A
Water: N/A

T (D) (B	SKETCH	PRELIMINARY	<u>FINAL</u>	TOTAL
Total Plans for		<u>4</u>	<u>2</u>	<u>6</u>	<u>12</u>
<u>1/24/2020 - 2/20/2020</u>		400.070	00.044	00.00	007.504
ACRES (Total)		126.273	92.241	88.99	307.504
(Area to be Dev) PRO - Proposed		12.775	53.4	22.938	89.113
LDP - Land Development Plan		0	2	4	6
RTRP - Revision to Record Plan		0	0	0	0
SF - Single Family - New		1	0	0	1
-	Existing	0	0	0	0
SD - Semi-Det	ached (Duplex) - New	0	0	0	0
	Existing	0	0	0	0
APT - Apartment - New		0	0	0	0
	Existing	0	0	0	0
TH - Townhous	se - New	0	0	0	0
	Existing	0	0	0	0
MH - Mobile H	ome - New	0	0	0	0
	Existing	0	0	0	0
CONDO - Condominium - New		0	0	0	0
	Existing	0	0	0	0
COMM - Commercial - New		0	0	1	1
	Existing	0	0	2	2
IND - Industrial - New		0	1	0	1
Existing		0	0	0	0
AG - Agricultural - New		0	1	1	2
Existing		0	0	0	0
OTHER - New		0	0	1	1
Existing		0	0	0	0
ANX - Annexation		6	0	4	10
RES - Residue		2	0	1	3
P - Public		5	0	0	5
QP - Quasi Public		0	0	0	0
OP - Open Space		0	0	0	0
LF - Linear Feet (Street)		0	0	0	0
Sewer - (On-Lot	1	0	0	1
	Existing On-Lot	0	0	0	0
	Public	0	2	1	3
	Existing Public	0	0	0	0
WATER - C	On-Lot	1	1	1	3
E	Existing On-Lot	0	0	0	0
	Public	0	1	1	2
Е	Existing Public	0	0	0	0

^{* &}lt;u>NOTE</u>: The acreage reported in the "Area to be Developed" line includes lands for : Annexations, Agriculture and Open Space