
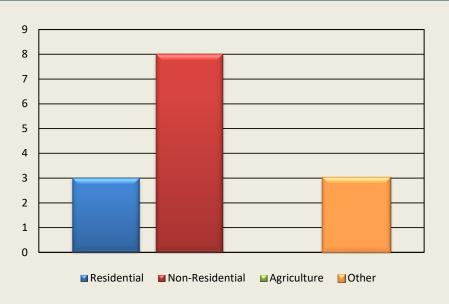


# Subdivision & Land Development October 23 – November 19, 2019 Berks County Planning Commission



# Types of New Development Housing: 2 Total Units Single Family Detached 0 Apartments 0 Townhouse 0 Semi Detached 0





<sup>\*</sup>Annexations, Municipal, Recreation, etc.

# Non-Residential: 166,373 Total Square Feet

Agriculture 0

Industrial/ Warehouse 124,809



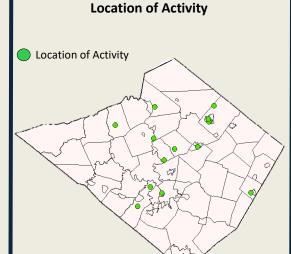


Public Quasi 0



Commercial Recreational







<sup>\*</sup>Please refer to Monthly Subdivision Review Activity Report for details.

# BERKS COUNTY PLANNING COMMISSION

# LAND DEVELOPMENT AND SUBDIVISION

# **ACTIVITY**

# **MONTHLY REPORT**

October 23, 2019 to November 19, 2019

# LAND DEVELOPMENTS AND SUBDIVISIONS

# **ACTIVITY**

# October 23, 2019 to November 19, 2019

# **SKETCH PLANS – REVIEW**

# 1. Georgetown Holding Group, Kutztown Borough - File #29-13391

Location: East side of South Whiteoak Street extending east

across Herring Alley to the west side if Stimmel Alley.

Applicant: Eagle Point Management
Owner: Eagle Point Management

Surveyor: C2C Design Group # of Lots or Units: 3 Annexations

Area to be Developed: 0.24
Total Acreage: 0.24
Linear Feet (street): N/A
Density: N/A
Sewer: N/A
Water: N/A

# PRELIMINARY PLANS - REVIEW

# 1. <u>Timet - Lab Expansion, Caernarvon Township - File #13-11660</u>

Location: Southeast side of the Hemlock Road and Mountain View Road

intersection.

Applicant: Timet Corporation
Owner: Timanium Metals Corp.
Surveyor: Stackhouse Bensinger, Inc.

# of Lots or Units: 1 EX Industrial

Area to be Developed: 0.45
Total Acreage: 33.96
Linear Feet (street): N/A
Density: N/A
Sewer: 1 EX P
Water: 1 EX P

# 2. <u>154 West Main Street, Fleetwood Borough – File #22-13373</u>

Location: South side of West Main Street at the intersection with North Chestnut

Street.

Applicant: Beckham & Pierce, Inc.
Owner: Strause Properties, LLC

Surveyor: C2C Design Group

# of Lots or Units: 1 EX SF, 6 EX TH, 1 Residue

Area to be Developed: 4.3
Total Acreage: 4.3
Linear Feet (street): N/A
Density: 1.86
Sewer: 7 EX P
Water: 7 EX P

#### 3. Mohrsville Road-Storage Unit Plan, Perry Township - File #47-13387

Location: East side of Mohrsville Road approximately 1,000-feet northeast of

the intersection with Main Street.

Applicant: John Kurtyka
Owner: John Kurtyka

Surveyor: The Crossroads Group, LLC

# of Lots or Units: 1 Commercial

Area to be Developed: 0.54
Total Acreage: 3.43
Linear Feet (street): N/A
Density: N/A
Sewer: N/A
Water: N/A

# PRELIMINARY PLANS - REVIEW (CONT'D)

# 4. 428 Penn Avenue, West Reading Borough - File #72-13388

Location: South side of Penn Avenue (S.R. 3422) at the intersection with

Tulpehocken Avenue.

Applicant: Turnberry Construction Group

Owner: Nickel Properties, LLC Surveyor: John W. Hoffert, PLS

# of Lots or Units: 1 Commercial

Area to be Developed: 0.27
Total Acreage: 0.27
Linear Feet (street): N/A
Density: N/A
Sewer: 1 P
Water: 1 P

# FINAL PLANS – REVIEW

# 1. <u>Boyertown Oral & Maxillofacial Surgery Properties, LLC LDP, Boyertown</u> Borough – File #11-13299

Location: Northern side of South Reading Avenue (S.R. 0562)

approximately 205-feet northeast of the intersection with

Apple Street.

Applicant: John Lignelli, II

Owner: Boyertown Oral& Maxillofacial Surgery Properties, LLC

Surveyor: Aston Surveyors/Engineers, Inc.

# of Lots or Units: 1 Commercial

Area to be Developed: 0.76
Total Acreage: 0.76
Linear Feet (street): N/A
Density: N/A
Sewer: 1 P
Water: 1 P

# 2. Sheds Unlimited LDP-Phase 2, Caernarvon Township - File #13-13132

Location: Eastern side of Valley Road approximately 700-feet south of the

intersection with Main Street (S.R. 0023)

Applicant: Holdings Unlimited, LLC Owner: Holdings Unlimited, LLC

Surveyor: McCarthy Engineering Assoc., Inc.

# of Lots or Units: 1 EX Industrial

Area to be Developed: 20.2
Total Acreage: 32.4
Linear Feet (street): N/A
Density: N/A
Sewer: 1 EX P
Water: 1 EX P

#### 3. Maidencreek TV and Appliance, Maidencreek Township - File #37-13392

Location: Northern side of Allentown Pike (U.S. 222) approximately 525-feet

southwest of the intersection with West Shore Drive (S.R. 0073).

Applicant: DKB Realty, LLC Owner: DKB Realty, LLC

Surveyor: Berks Surveying & Engineering, Inc.

# of Lots or Units: 1 Commercial

Area to be Developed: 1.7
Total Acreage: 1.6
Linear Feet (street): N/A
Density: N/A
Sewer: 1 P
Water: 1 P

# **FINAL PLANS - REVIEW (CONT'D)**

# 4. <u>Litzenberger Proposed Residence</u>, <u>Maxatawny Township – File #39-13386</u>

Location: East side of Schlegle Road approximately 1,000-feet south of

Greenwich/Maxatawny border.

Applicant: Nathan and Rachael Litzenberger
Owner: Nathan and Rachael Litzenberger
Surveyor: Berks Surveying & Engineering, Inc.

# of Lots or Units: 1 SF
Area to be Developed: 0.09
Total Acreage: 8.26
Linear Feet (street): N/A
Density: 0.121
Sewer: 1 OL
Water: 1 SF

# 5. Flex Membrane Building Addition - 5103A Pottsville Pike, Ontelaunee Township - File #45-2717

Location: South side of Energy Lane approximately 100-feet east of the

intersection with Pottsville Pike (S.R. 0061).

Applicant: Flex Membrane International Corp. Owner: Flex Membrane International Corp.

Surveyor: Stackhouse Bensinger, Inc.

# of Lots or Units: 1 Industrial

Area to be Developed: 2.0
Total Acreage: 4.441
Linear Feet (street): N/A
Density: N/A
Sewer: 1 P
Water: 1 OL

#### 6. Daycare @ 3 Meridian, Spring Township - File #59-11860

Location: Western side of Meridian Boulevard approximately 1,700-feet

northwest of the intersection with Broadcasting Road.

Applicant: Devimy Equities

Owner: Meridian Blvd Investors, LP Surveyor: McCarthy Engineering Assoc. Inc.

# of Lots or Units: 1 Commercial

Area to be Developed: 1.25
Total Acreage: 1.085
Linear Feet (street): N/A
Density: N/A
Sewer: 1 P
Water: 1 P

# **FINAL PLANS - REVIEW (CONT'D)**

#### 7. Job Van Leusden Property - 325 Miller Road, Spring Township - File #59-13393

Location: South side of Miller Road approximately 2,100-feet northeast of

Belsinger Road.

Applicant: Job Van Leusden
Owner: Job Van Leusden
Surveyor: C2C Design Group
# of Lots or Units: 1 Annexation, 1 Residue

Area to be Developed: 0.73
Total Acreage: 3.872
Linear Feet (street): N/A
Density: N/A
Sewer: N/A
Water: N/A

#### 8. Shalom Bible Fellowship Minor LDP, Upper Bern Township – File #67-13385

Location: Southwest corner of Old Route 22 and Schoolhouse Road.

Applicant: Shalom Bible Fellowship Owner: Shalom Bible Fellowship

Surveyor: OTM, LLC # of Lots or Units: 1 EX Other

Area to be Developed: 0.80
Total Acreage: 8.048
Linear Feet (street): N/A
Density: N/A
Sewer: N/A
Water: N/A

#### 9. 928 Pine Street Minor Subdivision, Windsor Township - File #73-13389

Location: North and south sides of Vine Street.

Applicant: Corey McCauley Owner: Marie E. Moll

Surveyor: Robert J. Beers, PLS # of Lots or Units: 1 SF, 1 Residue

Area to be Developed: 1.99
Total Acreage: 31.32
Linear Feet (street): N/A
Density: 0.064
Sewer: 1 OL
Water: 1 OL

	<b>SKETCH</b>	<b>PRELIMINARY</b>	<u>FINAL</u>	<b>TOTAL</b>
Total Plans for Period :	<u>1</u>	<u>4</u>	<u>9</u>	<u>14</u>
<u> 10/23/2019 - 11/19/20</u>	<u>19</u>			
ACRES (Total)	0.24	41.96	91.79	133.99
(Area to be Dev) PRO - Proposed	0.24	5.56	29.52	35.32
LDP - Land Development Plan	0	3	5	8
RTRP - Revision to Record Plan	0	0	0	0
SF - Single Family - New	0	0	2	2
Existing	0	1	0	1
SD - Semi-Detached (Duplex) - New	0	0	0	0
Existing	0	0	0	0
APT - Apartment - New	0	0	0	0
Existing	0	0	0	0
TH - Townhouse - New	0	0	0	0
Existing	0	6	0	6
MH - Mobile Home - New	0	0	0	0
Existing	0	0	0	0
CONDO - Condominium - New	0	0	0	0
Existing	0	0	0	0
COMM - Commercial - New	0	2	3	5
Existing	0	0	0	0
IND - Industrial - New	0	0	1	1
Existing	0	1	1	2
AG - Agricultural - New	0	0	0	0
Existing	0	0	0	0
OTHER - New	0	0	0	0
Existing	0	0	1	1
ANX - Annexation	3	0	1	4
RES - Residue	0	1	2	3
P - Public	0	0	0	0
QP - Quasi Public	0	0	0	0
OP - Open Space	0	0	0	0
LF - Linear Feet (Street)	0	0	0	0
Sewer - On-Lot	0	0	2	2
Existing On-Lot	0	0	0	0
Public	0	1	4	5
Existing Public	0	8	1	9
WATER - On-Lot	0	0	3	3
Existing On-Lot	0	0	0	0
Public	0	1	3	4
Existing Public	0	8	1	9

<sup>\*</sup> NOTE: The acreage reported in the "Area to be Developed" line includes lands for : Annexations, Agriculture and Open Space