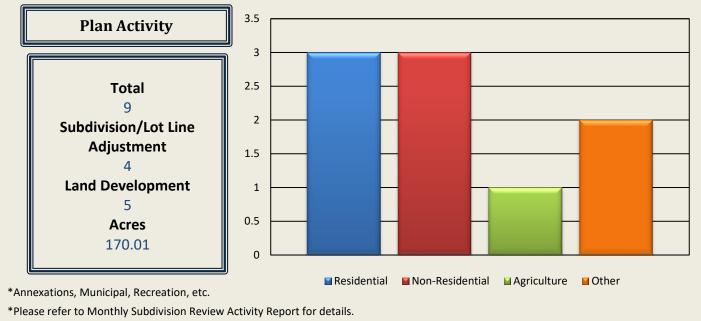


Subdivision & Land Development May 23 – June 19, 2019 **Berks County Planning Commission**









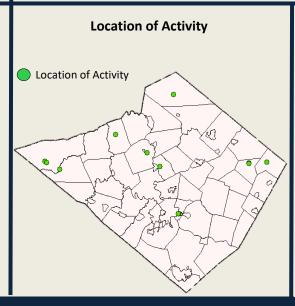
1,216,000

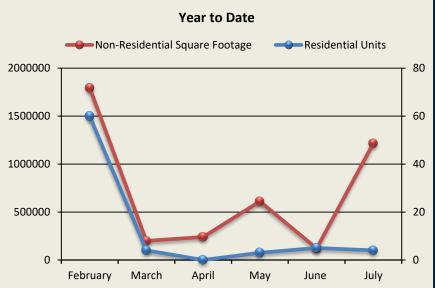
Commercial 4,000



Commercial Recreational







BERKS COUNTY PLANNING COMMISSION

LAND DEVELOPMENT AND SUBDIVISION

ACTIVITY

MONTHLY REPORT

March 22, 2019 to April 17, 2019

LAND DEVELOPMENTS AND SUBDIVISIONS

ACTIVITY

March 22, 2019 to April 17, 2019

SKETCH PLANS – REVIEW

1. Gary Mengel Subdivision, Bern Township - File #7-13329

Location: Southern side of Rick Road approximately 1,400-feet

west of W. Leesport Road.

Applicant: Gary L. Mengel, Jr.
Owner: Gary L. Mengel, Jr.
Surveyor: John W. Hoffert, PLS
of Lots or Units: 1 SF, 1 Residue

Area to be Developed: 3.83
Total Acreage: 12.348
Linear Feet (street): N/A
Density: 0.243
Sewer: 1 OL

Water:

2. Colebrookdale Railroad Second Street, Boyertown Borough - File #11-13330

Location: South side of E. 2nd Street and west side of Englesville Road.

Applicant: Redevelopment Authority of County of Berks

Owner: 10 East Second Street Associates, LP, Roy M., Jr. and Barbara

A. Bramm, Boyertown Tire Services, Inc.

Surveyor: Snyder Surveying, LLC 5 Annexations, 3 Residue

1 OL

Area to be Developed: 3.967
Total Acreage: 15.385
Linear Feet (street): N/A
Density: N/A
Sewer: N/A
Water: N/A

SKETCH PLANS – REVIEW (CONT.D)

3. Wolter-Fowler Annexation, Lower Alsace Township - File #34-13331

Location: Southern side of Hill Road approximately 4,250-feet northeast

of Haag Road.

Applicant: Richard C. Fowler

Owner: Ranier G. and Anita R. Wolter

Surveyor: OTM, LLC

of Lots or Units: 1 Annexation, 1 Residue

Area to be Developed: 0.312
Total Acreage: 18.50
Linear Feet (street): N/A
Density: N/A
Sewer: N/A
Water: N/A

PRELIMINARY PLANS - REVIEW

1. Berks Heim Subdivision, Bern Township - File #7-13285

Location: Northern and southern sides of County Welfare Road

and east side of Palisades Drive.

Applicant: County of Berks
Owner: County of Berks

Surveyor: Great Valley Consultants # of Lots or Units: 1 Quasi Public, 1 Residue

Area to be Developed: 84.25
Total Acreage: 739.85
Linear Feet (street): N/A
Density: N/A
Sewer: 1 EX P
Water: 1 EX P

2. <u>Boyertown Area School District - ADA, Title 1 XM, Athletic & Maintenance Modernization, Colebrookdale Township - File #16-12779</u>

Location: East and west sides of Monroe Street and south side of Montgomery

Avenue.

Applicant: Boyertown Area School District
Owner: Boyertown Area School District
Surveyor: Barry Isett & Associates, Inc.

of Lots or Units: 1 EX Public

Area to be Developed: 16.0
Total Acreage: 76.2
Linear Feet (street): N/A
Density: N/A
Sewer: 1 EX P
Water: 1 EX P

FINAL PLANS – REVIEW

1. Grove Road Subdivision, Maidencreek Township - File #37-5430

Location: Eastern side of Grove Road approximately 400-feet southwest of the

intersection with Guldin Road.

Applicant: Habitat for Humanity of Berks Co. Inc. Owner: Habitat for Humanity of Berks Co. Inc. Surveyor: Berks Surveying & Engineering, Inc.

of Lots or Units: 2 Semi-Detached

Area to be Developed: 0.4526
Total Acreage: 0.4526
Linear Feet (street): N/A
Density: 4.419
Sewer: 2 P
Water: 2 P

2. Renovation for Commonwealth Clinical Group Reading, PA, Reading City – File #49-13332

Location: Northwest side of the S. 5th Street and Laurel Street intersection.

Applicant: Gerald A. Menaguale, Jr.

Owner: Three Marauders Investments, LLC

Surveyor: Chesterville Architects PC

of Lots or Units: 1 EX Commercial

Area to be Developed: 0.049

Total Acreage: 0.51246556

Linear Feet (street): N/A
Density: N/A
Sewer: 1 EX P
Water: 1 EX P

3. Michael Weaver Annexation Subdivision, Spring Township - File #59-11847

Location: Eastern side of Mail Route Road approximately 2,000-feet

southeast of Old Fritztown Road.

Applicant: Michael L. Weaver
Owner: Michael L. Weaver
Surveyor: John W. Hoffert, PLS
of Lots or Units: 1 Annexation, 1 Residue

Area to be Developed: 1.618
Total Acreage: 3.137
Linear Feet (street): N/A
Density: N/A
Sewer: N/A
Water: N/A

FINAL PLANS - REVIEW (CONT'D)

4. WAWA Store #8051, Tilden Township – File #63-12045

Location: Southwest side of the Pottsville Pike (S.R.0061) and Lowland Road

intersection.

Applicant: WAWA Incorporated

Owner: Blue Mountain IPG Associates, LP

Surveyor: Bohler Engineering # of Lots or Units: 1 EX Commercial

Area to be Developed: 0.168
Total Acreage: 3.015
Linear Feet (street): N/A
Density: N/A
Sewer: 1 EX P
Water: 1 EX P

5. Linford Snyder Poultry Operation LDP, Upper Bern Township – File #67-13333

Location: North side of Mountain Road at the intersection with Mill Road.

Applicant: Linford Snyder

Owner: Linford R. and Audrey R. Snyder

Surveyor: Red Barn Consulting, Inc.

of Lots or Units: 1 Agriculture

Area to be Developed: 0.82
Total Acreage: 160.35
Linear Feet (street): N/A
Density: N/A
Sewer: N/A
Water: 1 OL

Total Plans for Period :	SKETCH 1	PRELIMINARY	FINAL 7	TOTAL
	<u>1</u>	<u>1</u>	<u></u>	<u>9</u>
<u>5/23/2019 - 6/19/2019</u> ACRES (Total)	30	63.83	305.291	399.121
(Area to be Dev) PRO - Proposed	1.57	45	123.441	170.011
(
LDP - Land Development Plan	0	1	4	5
RTRP - Revision to Record Plan	0	0	0	0
SF - Single Family - New	0	0	4	4
Existing	0	0	0	0
SD - Semi-Detached (Duplex) - New	0	0	0	0
Existing	0	0	0	0
APT - Apartment - New	0	0	0	0
Existing	0	0	0	0
TH - Townhouse - New	0	0	0	0
Existing	0	0	0	0
MH - Mobile Home - New	0	0	0	0
Existing	0	0	0	0
CONDO - Condominium - New	0	0	0	0
Existing	0	0	0	0
	_	_		
COMM - Commercial - New	0	0	1	1
Existing	0	0	1	1
IND - Industrial - New	0	1	1	2
Existing	0	0	0	0
AG - Agricultural - New	0	0	1	1
Existing	0	0	0	0
OTHER Name	0	0	0	0
OTHER - New	0	0	0	0
Existing	0	0	1	1
ANX - Annexation RES - Residue	2 2	0	9 5	11 7
RES - Residue	2	0	5	1
P - Public	0	0	0	0
QP - Quasi Public	0	0	0	0
OP - Open Space	0	0	0	0
or open space	· ·	O	Ü	· ·
LF - Linear Feet (Street)	0	0	0	0
Sewer - On-Lot	0	0	3	3
Existing On-Lot	0	0	1	1
Public	0	1	3	4
Existing Public	0	0	1	1
_	-	-	·	-
WATER - On-Lot	0	1	4	5
Existing On-Lot	0	0	1	1
Public	0	0	3	3
Existing Public	0	0	1	1

^{*} NOTE: The acreage reported in the "Area to be Developed" line includes lands for :

Annexations, Agriculture and Open Space