Subdivision & Land Development September 23, 2021 – October 20, 2021 Berks County Planning Commission



Types of New Development

Housing: 90 Total Units

Single Family Detached 2

Apartments 48



Townhouse 0



Mobile Homes 0



Semi Detached

Land Development

Type of Plans Reviewed

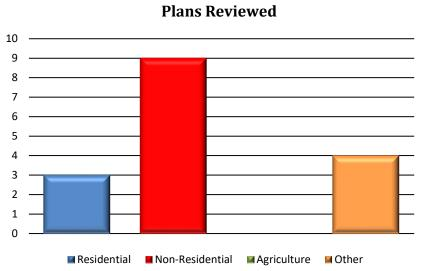
Total

16

Subdivision/Lot Line Adjustment

Acres

156.89



^{*}Other includes: Annexations, Municipal, Recreation, etc.

Non-Residential: 624,470.5 Total Square Feet

Agriculture 0



Industrial/ Warehouse 481,200



Commercial 70,177.5



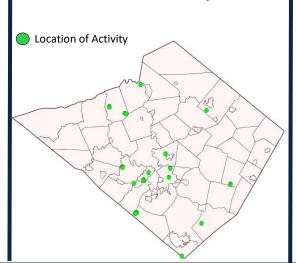
Public Quasi 73,093



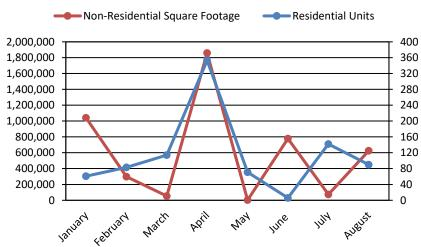
Commercial Recreational



Location of Activity



Year in Review: January – September 2021



^{*}Please refer to Monthly Subdivision Review Activity Report for details.

Total Plans for Period :	SKETCH 2	PRELIMINARY <u>6</u>	<u>FINAL</u> <u>8</u>	<u>TOTAL</u> <u>16</u>
<u>9/23/2021 - 10/20/2021</u>		440.044		
ACRES (Total)	142.011	113.014	445.043	700.068
(Area to be Dev) PRO - Proposed	44.635	44.759	67.496	156.89
LDP - Land Development Plan	1	4	3	8
RTRP - Revision to Record Plan	0	0	0	0
SF - Single Family - New	0	1	1	2
Existing	1	0	1	2
SD - Semi-Detached (Duplex) - New	0	40	0	40
Existing	0	0	0	0
APT - Apartment - New	0	48	0	48
Existing	0	0	0	0
TH - Townhouse - New	0	0	0	0
Existing	0	0	0	0
MH - Mobile Home - New	0	0	0	0
Existing	0	0	0	0
CONDO - Condominium - New	0	0	0	0
Existing	0	0	0	0
COMM - Commercial - New	0	3	2	5
Existing	0	1	1	2
IND - Industrial - New	1	0	0	1
Existing	0	0	Ö	0
AO A : K A	•	•	•	•
AG - Agricultural - New	0	0	0	0
Existing	0	0	0	0
OTHER - New	0	0	0	0
Existing	0	0	0	0
ANX - Annexation	0	1	9	10
RES - Residue	1	1	7	9
P - Public	0	1	0	1
QP - Quasi Public	0	0	0	0
QI Quasi i usilo	Ü	U	Ü	O
OP - Open Space	0	0	0	0
LE Lincon Foot (Ctroot)	0	4.400	0	4 400
LF - Linear Feet (Street)	0	1,193	0	1,193
Sewer - On-Lot	1	0	1	2
Existing On-Lot	1	1	1	3
Public	0	93	2	95
Existing Public	0	1	1	2
WATER - On-Lot	1	0	1	2
Existing On-Lot	1	1	1	3
Public	0	93	2	95
Existing Public	0	1	1	2
Existing Fubilit	3	1	1	_

^{*} NOTE: The acreage reported in the "Area to be Developed" line includes lands for:

Annexations, Agriculture and Open Space

BERKS COUNTY PLANNING COMMISSION

LAND DEVELOPMENT AND SUBDIVISION

ACTIVITY

MONTHLY REPORT

September 23, 2021 to October 20, 2021

LAND DEVELOPMENTS AND SUBDIVISIONS

ACTIVITY

September 23, 2021 to October 20, 2021

SKETCH PLANS – REVIEW

1. Gockley/Einink Subdivision, Brecknock Township - File #12-13560

Location: North side of the Pennypacker Road/Alleghenyville Road

(S.R.0568) intersection.

Applicant: Lamar & Michelle Gockley
Owner: Adam & Miranda Einink
Surveyor: John W. Hoffert, PLS

of Lots or Units: 1 Ex Single-Family, 1 Residue

Area to be Developed: 11.955
Total Acreage: 109.331
Linear Feet (street): N/A
Density: 0.018
Sewer: 1 EX OL
Water: 1 EX OL

2. <u>Jaindl Land Co.-Industrial Development, Tilden Township – File #63-13562</u>

Location: North side of Lowland Road approximately 600-feet northeast

of the Pottsville Pike (S.R.0061) intersection.

Applicant: Lovett Industrial, LLC
Owner: Steve and Sylvia DeCosta
Surveyor: Bohler Engineering PA, LLC

of Lots or Units: 1 Industrial

Area to be Developed: 32.68
Total Acreage: 32.68
Linear Feet (street): N/A
Density: N/A
Sewer: 1 OL
Water: 1 OL

PRELIMINARY PLANS - REVIEW

1. <u>Town Square Plaza Subdivision & LDP, Muhlenberg Township – File #42-11495</u>

Location: West side of N. 5th Street Highway (S.R. 2005) at the intersection

with Elnore Avenue.

Applicant: Temple Newco Developers, LLC

Owner: Target Corporation

Surveyor: Landcore Engineering Consultants, PC

of Lots or Units: 1 Commercial, 1 Residue

Area to be Developed: 0.659
Total Acreage: 9.659
Linear Feet (street): N/A
Density: N/A
Sewer: 1 P
Water: 1 P

2. 228 Moss Street - Iron Gate LDP, Reading City - File #49-11128

Location: West side of Moss Street approximately 130-feet south of Elm Street.

Applicant: Iron Gate Builders, Inc.

Owner: Ingenious Consulting Services, Inc. Surveyor: Ludgate Engineering Corporation

of Lots or Units: 1 Commercial

Area to be Developed: 0.23
Total Acreage: 0.23
Linear Feet (street): N/A
Density: N/A
Sewer: 1 P
Water: 1 P

3. Exeter Hall Land Development, Reading City - File #49-12265

Location: West side of N. 12th Street between Exeter Street and Bern Street.

Applicant: MPG Acquisitions, LLC

Owner: Albright College

Surveyor: Bogia Engineering, Inc. # of Lots or Units: 1 Annexation, 1 Commercial

1 P

Area to be Developed: 2.98
Total Acreage: 3.98
Linear Feet (street): N/A
Density: N/A
Sewer: 1 P

Water:

PRELIMINARY PLANS - REVIEW (CONT'D)

4. Furnace Hill, Robesonia Borough – File #52-10950

Location: Eastern side of S. Freeman Street approximately 120-feet southwest

of the intersection with Meadow Avenue.

Applicant: Grande Land LP
Owner: David P. Randler
Surveyor: C2C Design Group

of Lots or Units: 1 Single-Family, 40 Semi-Detached, 48 Apartments

Area to be Developed: 15.59
Total Acreage: 15.59
Linear Feet (street): 1,193.30
Density: 5.36
Sewer: 90 P
Water: 90 P

5. <u>Wilson H.S. Additions, Renovations & Athletic Facilities Improvements, Spring Township – File #59-11787</u>

Location: Northern side of Grandview Boulevard, northeastern side of Dwight

Street and southern side of Van Reed Road.

Applicant: Wilson School District
Owner: Wilson School District

Surveyor: K&W, LLC # of Lots or Units: 1 EX Public

Area to be Developed: 16.2
Total Acreage: 64.94
Linear Feet (street): N/A
Density: N/A
Sewer: 1 EX P
Water: 1 EX P

6. Kenworth of PA - Expansion, Upper Bern Township - File #67-12224

Location: Northern side of Motel Drive approximately 400-feet southwest of the

intersection with Mountain Road, north of I-78.

Applicant: Tim Mitchell

Owner: Gareth H. Mitchell Associates, LP

Surveyor: Stackhouse Bensinger, Inc.

of Lots or Units: 1 EX Commercial

Area to be Developed: 9.1
Total Acreage: 18.615
Linear Feet (street): N/A
Density: N/A
Sewer: 1 EX OL
Water: 1 EX OL

FINAL PLANS – REVIEW

1. 3011 Best Road Annexation, Caernarvon Township - File #13-13565

Location: Western side of Best Road approximately 1,288-feet of Mill Road.

Applicant: Elam B. & Elizabeth K. Martin Owner: Levi M. & Martha S. Martin Hershey Surveying, Inc. # of Lots or Units: 2 Annexations, 2 Residue

Area to be Developed: 0.45
Total Acreage: 29.3
Linear Feet (street): N/A
Density: N/A
Sewer: N/A

Water:

2. Rhoads Subdivision, Earl Township - File #20-8667

Location: North & south sides of Machamer Road approximately 1,500-feet

southwest of the hard bend in Machamer Road.

Applicant: Jeffrey & Catherine Rhoads
Owner: Jeffrey & Catherine Rhoads
Surveyor: Stackhouse Bensinger, Inc.

of Lots or Units: 1 Annexation, 1 Single-Family, 1 Residue

Area to be Developed: 4.846
Total Acreage: 11.558
Linear Feet (street): N/A
Density: 0.182
Sewer: 1 OL
Water: 1 OL

3. 1053 Brownsville Road Annexation, Lower Heidelberg Township - File #35-13561

Location: Northeastern side of Brownsville Road approximately 1,674-feet

east of Heffner Road.

Applicant: Nicholas & Allen Henn
Owner: Tobias & Jenna Knetchtle
Surveyor: Impact Engineering Group

of Lots or Units: 1 EX Single-Family, 4 Annexations, 1 Residue

Area to be Developed: 24.02
Total Acreage: 24.02
Linear Feet (street): N/A
Density: 0.166
Sewer: 1 EX OL
Water: 1 EX OL

FINAL PLANS - REVIEW (CONT'D)

4. GDP Kutztown - Mavis Discount Tire, Maxatawny Township - File #39-12473

Location: South side of Kutztown Road at the intersection with Ivy League Drive.

Applicant: GDP Kutztown, LLC
Owner: Regent - Kutztown, LLC
Surveyor: Bohler Engineering NJ, LLC
of Lots or Units: 1 Commercial, 1 Residue

Area to be Developed: 1.2
Total Acreage: 31.56
Linear Feet (street): N/A
Density: N/A
Sewer: 1 P
Water: 1 P

5. <u>4608 Penn Avenue, South Heidelberg Township – File #58-13247</u>

Location: Southeastern side of the Penn Avenue (US 422) and Aspen

Avenue intersection.

Applicant: E. C. Shenk Enterprises LLC Owner: E. C. Shenk Enterprises LLC

Surveyor: Berks Surveying & Engineering, Inc.

of Lots or Units: 1 EX Commercial

Area to be Developed: 0.17
Total Acreage: 1.87
Linear Feet (street): N/A
Density: N/A
Sewer: 1 EX P
Water: 1 EX P

6. <u>Daycare at 3 Meridian, Spring Township – File #59-11860</u>

Location: Western side of Meridian Boulevard approximately 1,700-feet

northwest of the intersection with Broadcasting Road.

Applicant: Equus Capital Partners, Ltd.
Owner: Meridian Blvd Investors, LP

Surveyor: McCarthy Engineering Associates, Inc

of Lots or Units: 1 Commercial

Area to be Developed: 1.25
Total Acreage: 1.085
Linear Feet (street): N/A
Density: N/A
Sewer: 1 P
Water: 1 P

FINAL PLANS - REVIEW (CONT'D)

7. Dean Annexation, Union Township - File #66-13556

Location: Western side of Geigertown Road at the intersection of Fire

Tower Road and the northern side of Woodglen Road.

Applicant: John & Kay Dean Owner: John & Kay Dean

Surveyor: Boyer Engineering LLC # of Lots or Units: 1 Annexation, 1 Residue

Area to be Developed: 10.56
Total Acreage: 37.65
Linear Feet (street): N/A
Density: NA
Sewer: NA
Water: N/A

8. Rohrer/DeTurk Annexation, Upper Bern Township - File #67-13562

Location: Both sides of Phillips Lane at the intersection with Lesher Mill Road.

Applicant: Jeffrey Rohrer Owner: Jeffrey Rohrer

Surveyor: Spotts, Stevens & McCoy # of Lots or Units: 1 Annexation, 1 Residue

Area to be Developed: 25.0
Total Acreage: 308.0
Linear Feet (street): N/A
Density: N/A
Sewer: N/A
Water: N/A