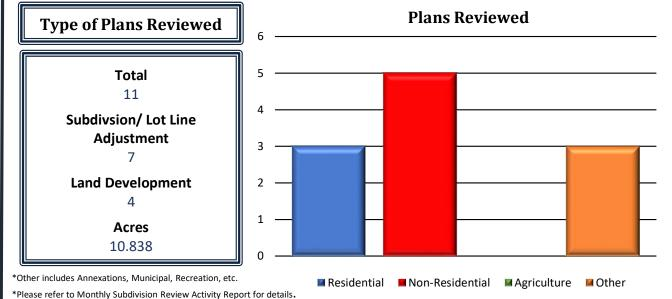


Subdivision & Land Development December 21, 2022 – January 19, 2023 Berks County Planning Commission







Non-Residential: 8,296 Total Square Feet

Industrial/

Warehouse

Agriculture 0



Commercial 8,296



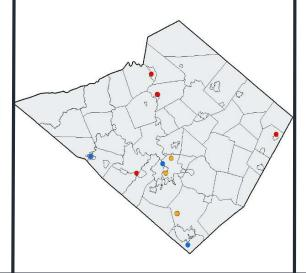
Public Quasi 0



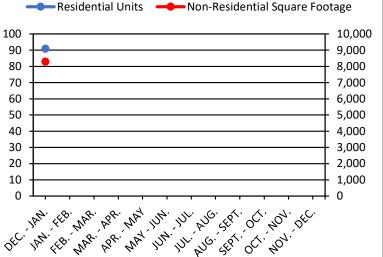
Commercial Recreational



Location of Activity



Year in Review: December 2022 – January 2023



Land-use Map, Plan Details and Previous Reports at www.countyofberks.com/planning



LAND DEVELOPMENT AND SUBDIVISION ACTIVITY

MONTHLY REPORT

December 21, 2022 to January 19, 2023

SKETCH PLANS - REVIEW

No Sketch Plans received for review.



PRELIMINARY PLANS – REVIEW

1.

• •				
File #:	49-13710			
Subdivision Name:	222 Car Wash			
Municipality:	City of Reading			
Plan Type:	PRELIMINARY			
Location:	East side of N. 5th Street approximately 300-feet north of Amity Street.			
Applicant:	1527 N 5th Street LLC			
Owner:	Andy Roland			
Surveyor:	Bogia Engineering Inc			
# of Lots or Units:	1 Other			
Area to be Developed:	0			
Total Acreage:	0.9			
Linear Feet (street):	N/A			
Sewer:	N/A			
Water:	N/A			

File #:	69-5005				
Subdivision Name:	Eddinger Propane For Accessory Building				
Municipality:	Washington Township				
Plan Type:	PRELIMINARY				
Location:	Western side of Main Street (S.R.0100) approximately 800-feet northeast of the intersection with 9th Street.				
Applicant:	Thomas G. Eddinger				
Owner:	Thomas G. Eddinger				
Surveyor:	OTM LLC				
# of Lots or Units:	1 Existing Commercial				
Area to be Developed:	0.93				
Total Acreage:	10.9				
Linear Feet (street):	N/A				
Sewer:	1 EX P				
Water:	1 EX P				



PRELIMINARY PLANS - REVIEW (CONT'D)

0.					
File #:	74-13716				
Subdivision Name:	Zimmerman Martin Subdivision				
Municipality:	Womelsdorf Borough				
Plan Type:	PRELIMINARY				
Location:	Northeastern side of Mill Road approximately 666-feet eastern side of North 3rd Street.				
Applicant:	Lester and Elva M. Zimmerman				
Owner:	Dwain M. Martin and Jan Ranae Martin				
Surveyor:	John W. Hoffert PLS Ltd.				
# of Lots or Units:	8 Townhouses, 1 Annexation, 1 Residue				
Area to be Developed:	1.256				
Total Acreage:	2.46				
Linear Feet (street):	N/A				
Sewer:	8 P				
Water:	8 P				



FINAL PLANS – REVIEW

1.

**					
File #:	13-11997				
Subdivision Name:	Morgantown Apartments				
Municipality:	Caernarvon Township				
Plan Type:	FINAL				
Location:	Northeast side of the Main Street (S.R0023) and Morgan Way intersection.				
Applicant:	Apartments on Main, LLC				
Owner:	Apartments on Main, LLC				
Surveyor:	Commonwealth Engineers, Inc.				
# of Lots or Units:	1 Annexation, 77 Apartments				
Area to be Developed:	4.9				
Total Acreage:	8.326				
Linear Feet (street):	N/A				
Sewer:	77 P				
Water:	77 P				

File #:	24-13715
Subdivision Name:	Our Town Foundation LD
Municipality:	Hamburg Borough
Plan Type:	FINAL
Location:	North side of Washington Street approximately 200-feet east of S. 2nd Street.
Applicant:	Our Town Foundation Inc.
Owner:	Our Town Foundation Inc.
Surveyor:	The Crossroads Group, LLC
# of Lots or Units:	1 Commercial
Area to be Developed:	0.66
Total Acreage:	0.88
Linear Feet (street):	N/A
Sewer:	1 P
Water:	1 P



FINAL PLANS - REVIEW (CONT'D)

3.

-					
File #:	47-13717				
Subdivision Name:	Shoemakersville Swimming Pool 1003 Main Street				
Municipality:	Perry Township				
Plan Type:	FINAL				
Location:	Northeastern side of Main Street approximately 1,381-feet east of Hall Road.				
Applicant:	PINTZUK Brown Realty Group				
Owner:	Shoemakersville Borough				
Surveyor:	Robert E. Blue, Consulting Engineers, P.C.				
# of Lots or Units:	1 Commercial, 1 Residue				
Area to be Developed:	0.6812				
Total Acreage:	4.375				
Linear Feet (street):	N/A				
Sewer:	1 P				
Water:	1 P				

File #:	49-13038				
Subdivision Name:	Berks Catholic High School Pavilion				
Municipality:	City of Reading				
Plan Type:	FINAL				
Location:	Northeast side of the E. Wyomissing Boulevard and S. Parkside Drive intersection.				
Applicant:	Berks Catholic High School				
Owner:	The Roman Catholic Diocese of Allentown PA				
Surveyor:	Stackhouse Bensinger, Inc.				
# of Lots or Units:	1 Other				
Area to be Developed:	0.11				
Total Acreage:	25.18				
Linear Feet (street):	N/A				
Sewer:	N/A				
Water:	N/A				



FINAL PLANS - REVIEW (CONT'D)

5.

File #:	51-13712			
Subdivision Name:	James Bell Subdivision			
Municipality:	Robeson Township			
Plan Type:	FINAL			
Location:	Northwestern side of Westley Road and Morgantown Road (S.R.0010) approximately 1,206-feet northwest of Golf Course Road.			
Applicant:	James Bell			
Owner:	James Bell			
Surveyor:	Spotts, Stevens and McCoy			
# of Lots or Units:	2 Annexations, 2 Residue			
Area to be Developed:	0.18			
Total Acreage:	16.405			
Linear Feet (street):	N/A			
Sewer:	N/A			
Water:	N/A			

File #:	56 & 47-13718					
Subdivision Name:	Shoemakersville Plaza 1050 Shoemaker Avenue					
Municipality:	Shoemakersville Borough					
Plan Type:	FINAL					
Location:	Southwestern side of Pottsville Pike (S.R.0061) approximately 2,108-feet east of Bellevue Avenue.					
Applicant:	PINTZUK Brown Realty Group					
Owner:	Home Elite LTD/Shomksvl PLZ LP					
Surveyor:	Robert E. Blue, Consulting Engineers, P.C.					
# of Lots or Units:	1 Commercial, 1 Residue					
Area to be Developed:	0.4903					
Total Acreage:	7.2039					
Linear Feet (street):	N/A					
Sewer:	1 P					
Water:	1 P					



FINAL PLANS - REVIEW (CONT'D)

7.

58-13249				
Popeye's Louisiana Kitchen, INC				
South Heidelberg Township				
FINAL				
Southwest side of the Penn Avenue (S.R.0422) and Green Valley Road intersection.				
MOTUS Equities				
Members 1st Federal Credit Union				
C2C Design Group				
1 Commercial				
0.99				
1.157				
N/A				
1 P				
1 P				

File #:	75-13719			
Subdivision Name:	Windsor Street Semi's Subdivision			
Municipality:	Wyomissing Borough			
Plan Type:	FINAL			
Location:	East of Windsor Street approximately 432' northeast of North 4th Street.			
Applicant:	Nino Giannotti			
Owner:	Nino Giannotti			
Surveyor:	John W. Hoffert PLS Ltd.			
# of Lots or Units:	6 Semi-Detached			
Area to be Developed:	0.64			
Total Acreage:	0.64			
Linear Feet (street):	N/A			
Sewer:	6 P			
Water:	6 P			

Total Plans for Period :	SKETCH 0	PRELIMINARY 3	<u>FINAL</u> <u>8</u>	<u>TOTAL</u> <u>11</u>
12/21/2022 - 1/19/2023 ACRES (Total) (Area to be Dev) PRO - Proposed	0	14.26 2.186	64.167 8.652	78.427 10.838
LDP - Land Development Plan RTRP - Revision to Record Plan	0	1	3	4 0
SF - Single Family - New Existing	0	0	0	0
SD - Semi-Detached (Duplex) - New Existing	0	0	6	6
APT - Apartment - New Existing	0	0	77 0	77 0
TH - Townhouse - New Existing	0	8 0	0	8
MH - Mobile Home - New Existing	0	0	0	0
CONDO - Condominium - New Existing	0	0	0	0
COMM - Commercial - New Existing	0	0 1	4 0	4
IND - Industrial - New Existing	0	0	0	0
AG - Agricultural - New Existing	0	0 0	0	0
OTHER - New	0	1	1	2
Existing ANX - Annexation RES - Residue	0 0 0	0 1 1	0 3 4	0 4 5
P - Public QP - Quasi Public	0	0 0	0	0
OP - Open Space	0	0	0	0
LF - Linear Feet (Street)	0	0	0	0
Sewer - On-Lot Existing On-Lot Public Existing Public	0 0 0 0	0 0 9 0	0 0 87 0	0 0 96 0
WATER - On-Lot Existing On-Lot Public Existing Public	0 0 0 0	0 0 9 0	0 0 87 0	0 0 96 0

 $^{^{\}star}$ NOTE: The acreage reported in the "Area to be Developed" line includes lands for : Annexations, Agriculture and Open Space



Berks County Services Center | 633 Court Street, 14th Floor Reading, PA 19601- 4309 Phone: 610.478.6300 | Fax: 610.478.6316 | Email: planning @countyofberks.com

ENDORSED LAND DEVELOPMENT & SUBDIVISION

ACTIVITY MONTHLY SUMMARY

The following data sheet has been created from the Land Development & Subdivision Plan Endorsement Activity compiled by the Berks County Planning Commission. The data for this report has been developed from endorsement activity for land development and subdivision plans, which are submitted to the Berks County Planning Commission after municipal approval and prior to the recording of the plan.

This data sheet began to tabulate the <u>endorsed plan activity</u> for a one-month period of time in January 2002. Data is provided in one column for the monthly activity and a cumulative year-to-date column that gives the yearly total for the appropriate row as it relates to the month. Data from the same month of the previous year and the cumulative year-to-date totals are also provided for yearly comparisons.

This data sheet is broken down for the month January 2023.

All abbreviations used are explained at the bottom of the data sheet. The types of units that are included in the "other" row are also explained.

ENDORSED LAND DEVELOPMENT AND SUBDIVISION ACTIVITY MONTHLY SUMMARY

	2022		2023	
	January	Year	January	Year
	2022	to Date	2023	to Date
Total # of Plans Endorsed	11	11	13	13
Total # of Residential Units	29	29	51	51
SF	29	29	3 ,	3
SD	0	0	0	0
MH	0	0	0	0
TH	0	0	14	14
APT.	0	0	34	34
CONDO	0	0	0	0
Total Non-Residential Units	23	23	26	26
Comm.	1	1	5	5
Ind.	1	1	2	2
Other*	21	21	19	19
TOTAL UNITS	52	52	77	77
Linear Feet of New Street	1,985.00	1,985.00	0.00	0.00
Time of Mater Comple				
Type of Water Supply	00	00		
OL	29	29	2	2
P	2	2	54	54
SP	0	0	0	0
Type of Sewage Disposal				
OL	1	1	2	2
Р	2	2	54	54
SP	1	1	0	0
·	'	1		
Gross Acreage Proposed for Development	140.23	140.23	529.71	529.71

Abbreviations: SF - Single Family

TH - Townhouse

OL - On-Lot

SD - Semi-Detached

Apt. - Apartment

P - Public

MH - Mobile Home

Condo - Condominium

SP - Semi-Public

NOTE: The acreage reported in the "Gross Acreage Proposed for Development" line includes lands for : Annexations, Agriculture and Open Space

^{*}Includes annexations, woodland, agriculture, municipal, community buildings, etc.